

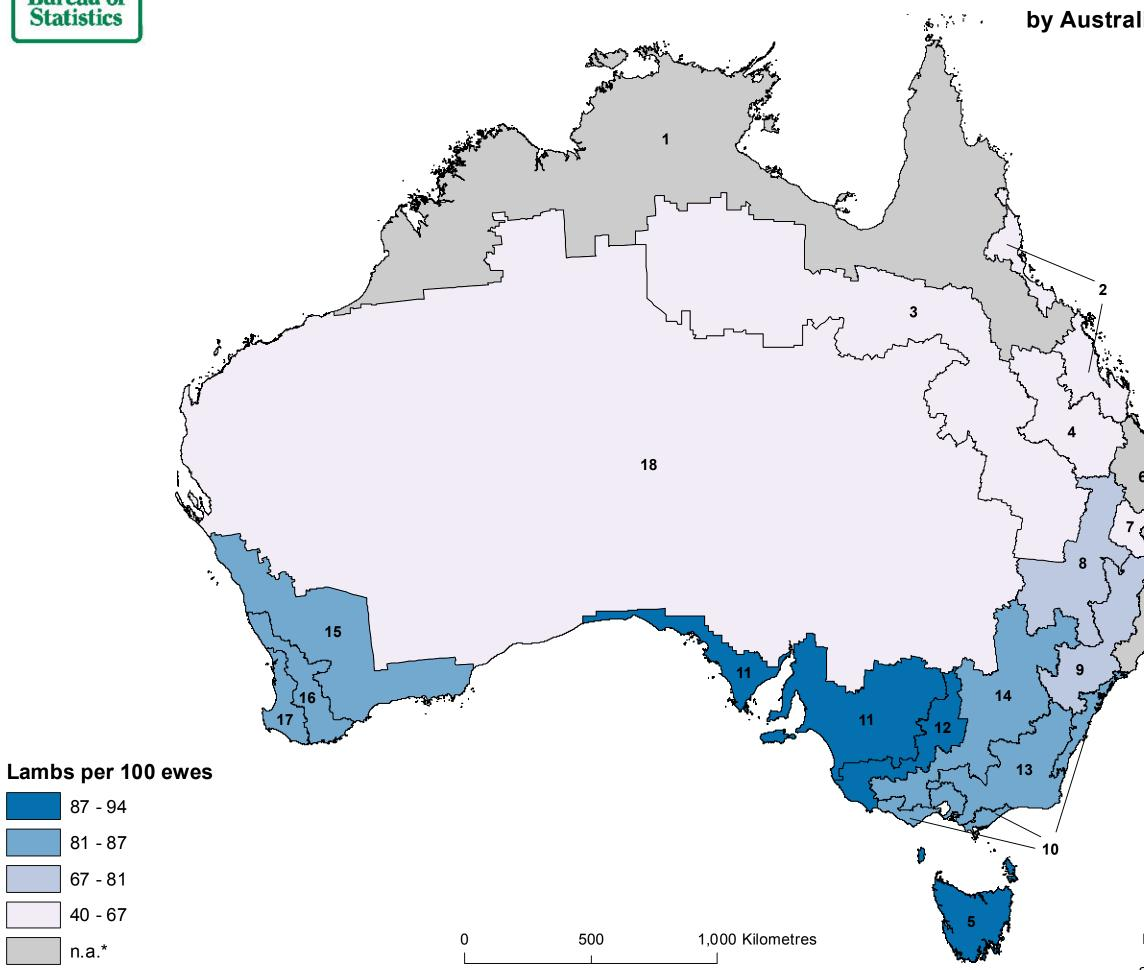
by Australian Agricultural Environments

Australian Agricultural Environments

- 1 Tropics
- 2 Tropical Coast
- 3 Semi Arid
- 4 Subtropical Plains
- 5 Temperate Coast South
- 6 Subtropical Coast
- 7 Wheatbelt Downs
- 8 Wheatbelt North
- 9 Subtropical Highlands
- 10 Temperate Coast East
- 11 Wheatbelt Central
- 12 Wheatbelt Central East
- 13 Temperate Highlands
- 14 Wheatbelt East
- 15 Wheatbelt West
- 16 Mediterranean West
- 17 Temperate Coast West

18 - Arid





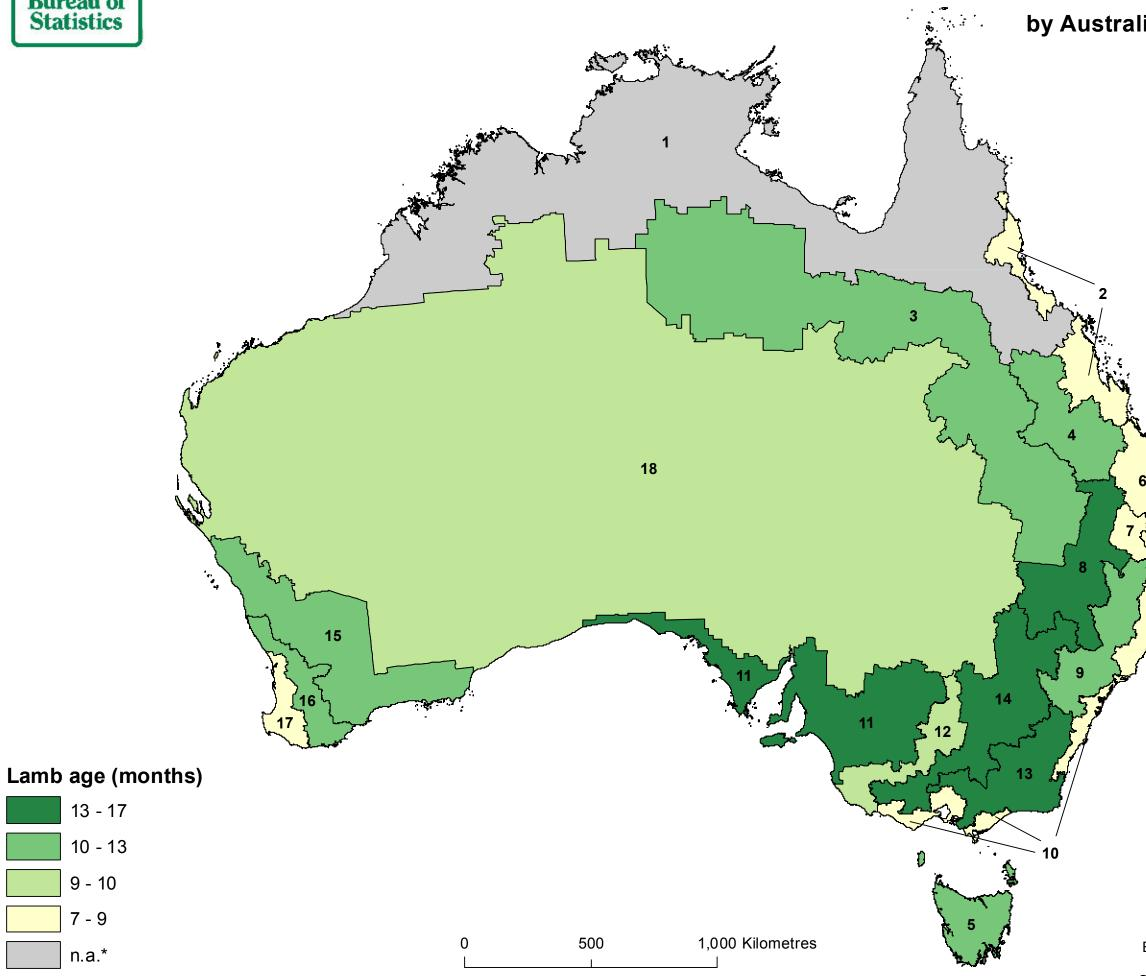
by Australian Agricultural Environments

Australian Agricultural Environments

- 1 Tropics
- 2 Tropical Coast
- 3 Semi Arid
- 4 Subtropical Plains
- 5 Temperate Coast South
- 6 Subtropical Coast
- 7 Wheatbelt Downs
- 8 Wheatbelt North
- 9 Subtropical Highlands
- 10 Temperate Coast East
- 11 Wheatbelt Central
- 12 Wheatbelt Central East
- 13 Temperate Highlands
- 14 Wheatbelt East
- 15 Wheatbelt West
- 16 Mediterranean West
- 17 Temperate Coast West

18 - Arid





by Australian Agricultural Environments

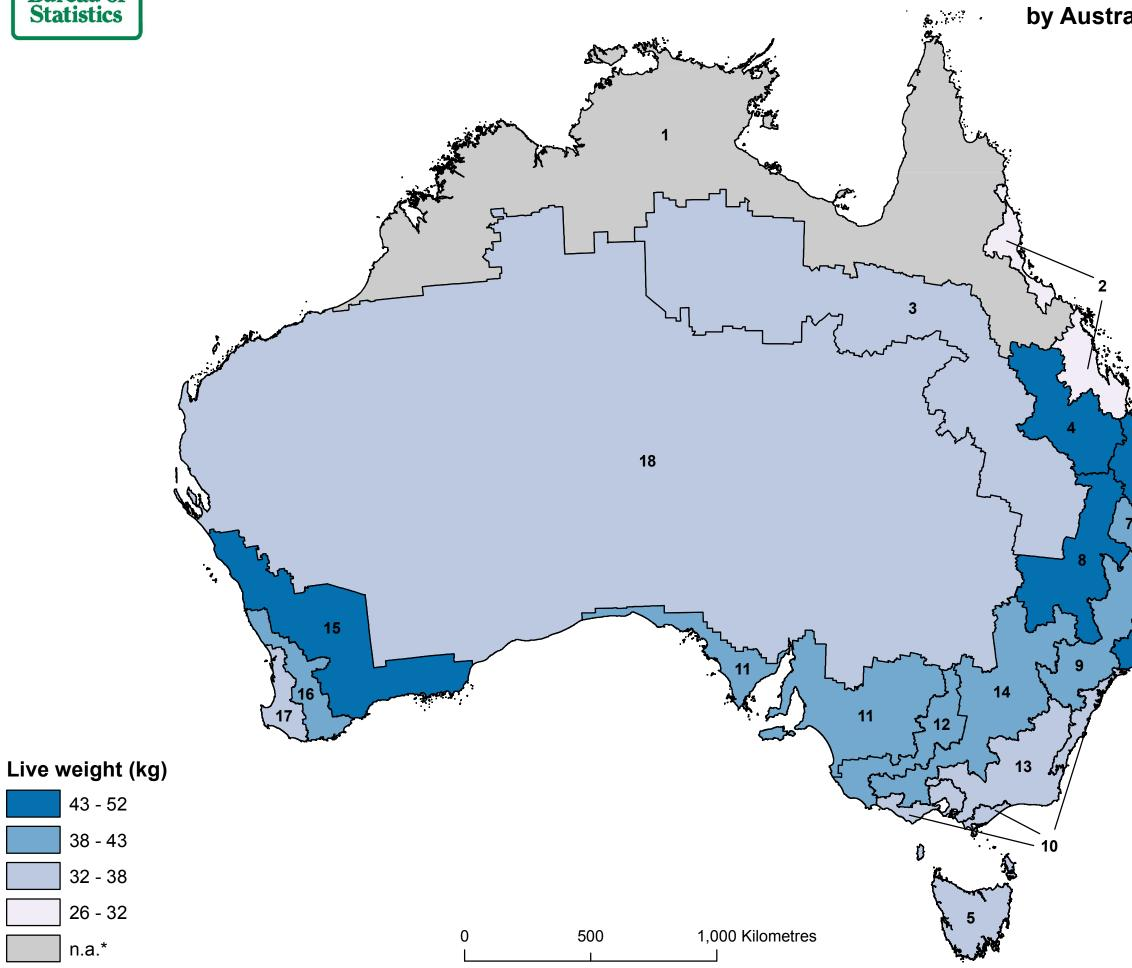
Australian Agricultural Environments

- 1 Tropics
- 2 Tropical Coast
- 3 Semi Arid
- 4 Subtropical Plains
- 5 Temperate Coast South
- 6 Subtropical Coast
- 7 Wheatbelt Downs
- 8 Wheatbelt North
- 9 Subtropical Highlands
- 10 Temperate Coast East
- 11 Wheatbelt Central
- 12 Wheatbelt Central East
- 13 Temperate Highlands
- 14 Wheatbelt East
- 15 Wheatbelt West
- 16 Mediterranean West
- 17 Temperate Coast West

18 - Arid







Average live weight of lambs turned off, 2011-12

by Australian Agricultural Environments

Australian Agricultural **Environments**

- 1 Tropics
- 2 Tropical Coast
- 3 Semi Arid
- 4 Subtropical Plains
- 5 Temperate Coast South
- 6 Subtropical Coast
- 7 Wheatbelt Downs
- 8 Wheatbelt North
- 9 Subtropical Highlands
- 10 Temperate Coast East
- 11 Wheatbelt Central
- 12 Wheatbelt Central East
- 13 Temperate Highlands
- 14 Wheatbelt East
- 15 Wheatbelt West
- 16 Mediterranean West
- 17 Temperate Coast West
- 18 Arid